
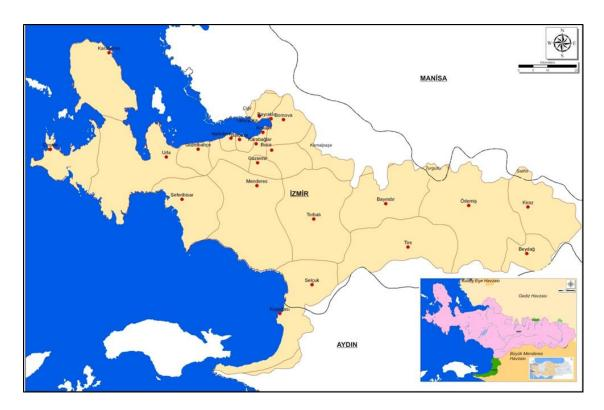
## KUCUK MENDERES RIVER BASIN



## **KUCUK MENDERES RIVER BASIN**

Kucuk Menderes Basin is located between Gediz and Buyuk Menderes Basins in western Türkiye and drains its water with Kucuk Menderes River and other streams to the Aegean Sea.



**Kucuk Menderes Basin Map** 

The basin area is approximately 702.931 ha and covers 0.9% of Turkey's surface area. The provinces of İzmir, Aydın and Manisa are located in the Küçük Menderes Basin. The spatial information of the provinces within the borders of the basin is given in the table below.

#### Provinces and their areas in the basin

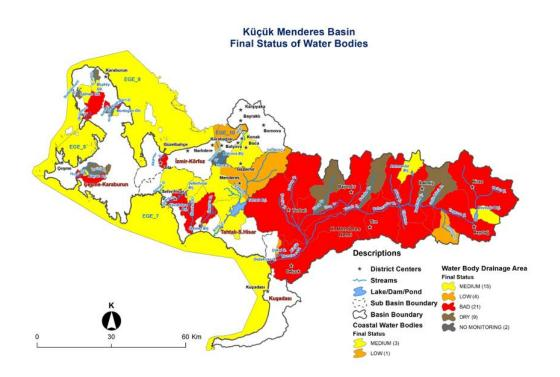
| Provinces | _         | Part of the<br>Province in The<br>Basin (Ha) |     | the Basin to the |
|-----------|-----------|--|-----|------------------|
| İzmir     | 1.197.300 | 668.858                                      | 56  | 95               |
| Aydın     | 158.200   | 25.929                                       | 16  | 4                |
| Manisa    | 1.381.000 | 5.658  | 0,8 | 1                |

## RIVER BASIN MANAGEMENT PLAN

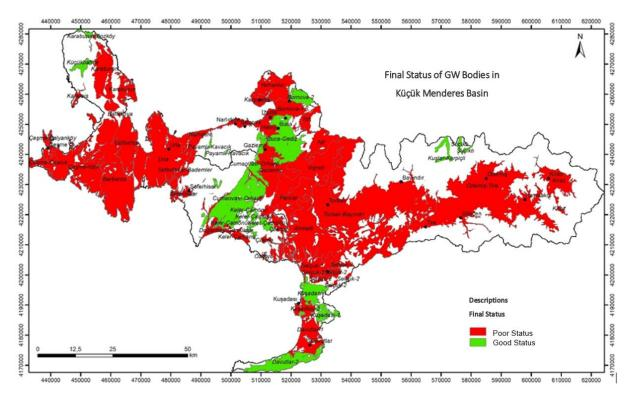
Kucuk Menderes Basin River Basin Management Plan (NHYP) was prepared in 2019, and as of 2020, its implementation has started to be followed through the National Water Information System (USBS).



In the Kucuk Menderes Basin; there are a total of 56 surface water bodies, including 38 River Water Bodies, 13 Lake Water Bodies, 1 Transitional Water Bodies, and 4 Coastal Water Bodies.



There are 42 underground water bodies in the Kucuk Menderes Basin.



1055 measures have been determined in order to ensure that all water bodies in the Kucuk Menderes Basin are in good condition and that the ones that are in good condition are protected. The main groups of measures are listed below.

- Construction of a Sanitary Landfill
- Construction of Animal Manure Storage Tank in Animal Farm/Facility
- Implementation of the Good Agricultural Practices Code Communiqué on the Prevention of Nitrate Pollution in Waters Caused by Agricultural Activities
- Detection of existing unregistered wells and prevention of opening new ones
- Improvement of Wastewater Treatment Plants
- Transfer of olive oil factories from 3-phase system to 2-phase system
- Closure of unsanitary landfills
- Combating Invasive Species and Control of Fishing
- Modernization of irrigation
- Crop rotation in agricultural areas
- Implementation of Environmental Flow Regime
- Construction of Fish Passes
- Reducing loss/leakage rates by reducing pressure on transmission lines
- Construction of Wastewater Treatment Plants with Appropriate Treatment
- Construction of sewer infrastructure
- Construction of Secondary Treatment and Wastewater Treatment Plant
- Construction of gasification facility for liquid and solid wastes from Table Olive and Olive Oil Production activities

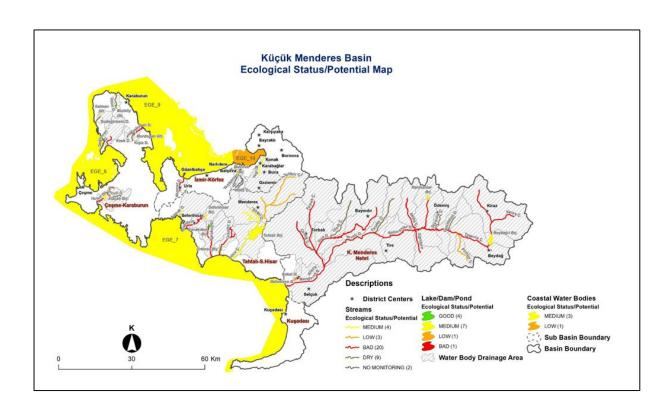
## WATER QUALITY

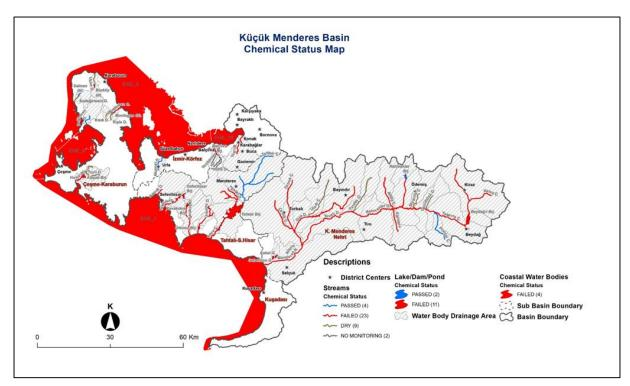
## Surface Water Status

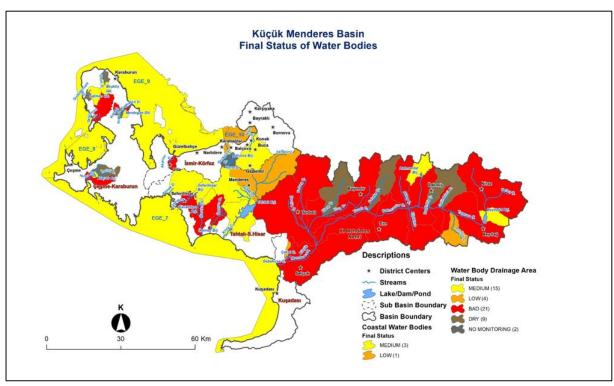
As a result of monitoring studies in rivers, lakes, coastal and transitional water bodies, their ecological and chemical status has been evaluated and their final status has been determined. Accordingly, out of a total of 56 water bodies, 21 are classified as poor, 6 as poor and 18 as moderate.

**Final Status of Surface Water Bodies** 

| STATUS        | RIVER BODY | LAKE BODY | COASTAL<br>BODY | TOTAL |
|---------------|------------|-----------|-----------------|-------|
| BAD           | 20         | 1         | 0               | 21    |
| POOR          | 3          | 1         | 1               | 5     |
| MODERATE      | 4          | 11        | 3               | 18    |
| DRY           | 9          | 0         | 0               | 9     |
| NO MONITORING | 2          | 0         | 0               | 2     |
| TOTAL         | 38         | 13        | 4               | 55    |







## Physicochemical Parameters Not Achieving Environmental Objectives in Surface Water Bodies

pH, Dissolved Oxygen, Electrical Conductivity, RES 436-525-620 nm, BOD, COD, Ammonium nitrogen, Nitrate Nitrogen, TKN, TN, TP, Ortho Phosphate Phosphorus, Fluoride, Manganese, Selenium

#### **Priority Substances Not Achieving Environmental Objectives in Surface Water Bodies**

Anthracene, C10-13 Chloralkanes, Benzo(a)pyrene, Floranthene, Lead, Nickel, 4-nonylphenol (branched), Naphthalene, Heptachlor epoxide, Cadmium, Dichlorvos, Pentachlorobenzene, 4-nonylphenol, Cypermethrin, Heptachlor, 4-(1, 1',3,3'-tetramethylbutyl)-phenol (Octylphenol)

#### **Specific Pollutants Not Achieving Environmental Objectives in Surface Water Bodies**

1-Chloronaphthalene, 1-methylnaphthalene, 2,4,6-tri-tert-butylphenol, 2-chloronaphthalene, 4-Aminoazobenzene, 4-chloroaniline, Aluminum, Antimony, Acenaphthene, Copper, Benzo(a)fluorene, Bis (2- ethylhexyl) terephthalate, Boron, Cyfluthrin, Zinc, DDT (total), Decamethylcyclopentasiloxane, Iron, Ethalfluraline, Phenantrene, Florene, Imidacloprid, Chloroacetic acid, Cobalt, Chrysen, Chromium, Parathion Methyl, PCB 28, Perylene, Pyrene, Titanium, Propylbenzene, Tridecane, Vanadium

#### Biological Quality Indicators



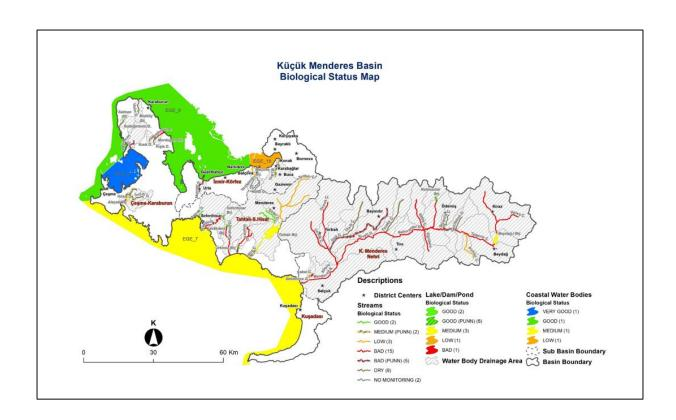




Galathae bolivori



Oxynoemacheilus germencicus

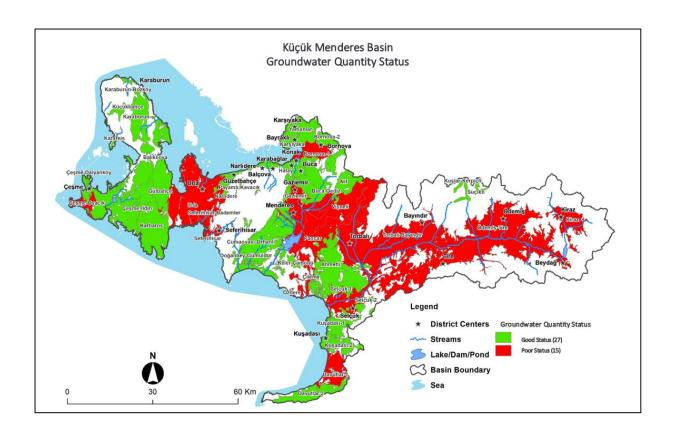


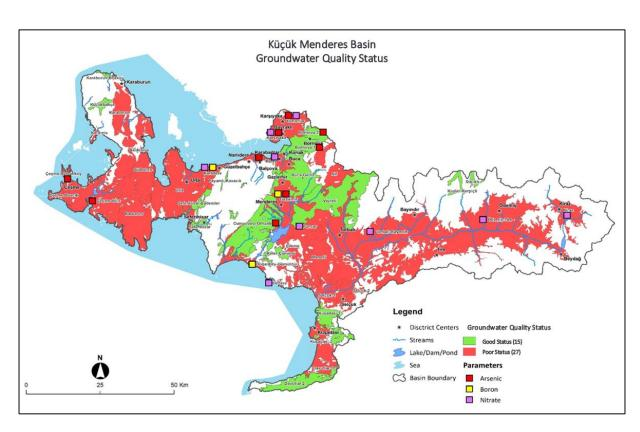
| Biological Parameters Not Achieving Environmental Objectives in Surface Water Bodies |  |   |  |  |  |
|--|--|---|--|--|--|
| River Water Bodies   | Lake Water Bodies  | Coastal Water Bodies                        |  |  |  |
| Phytobenthos, Macroinvertebrate, Fish, Macrophyte                                    | Phytoplankton, Phytobenthos,<br>Macroinvertebrate, Fish,<br>Macrophyte | Phytoplankton, Benthic<br>Macroinvertebrate |  |  |  |

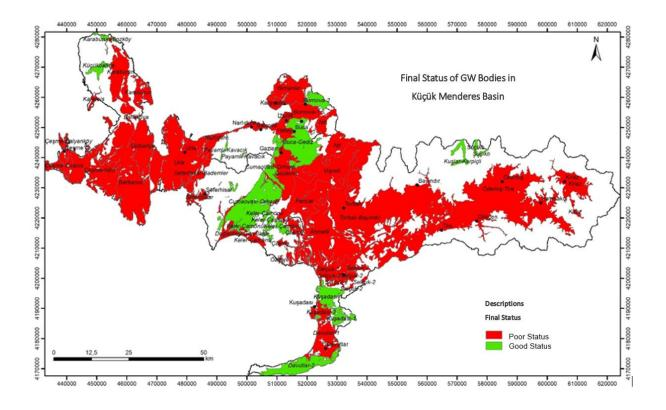
## Groundwater Status

As a result of monitoring studies in 42 groundwater bodies, 11 groundwater bodies in the basin are classified in "good status" and the remaining 31 bodies are classified in "poor status".

| QUANTITY<br>STATUS | GWB | QUALITY<br>STATUS | GWB | FINAL STATUS | GWB |
|--------------------|-----|-------------------|-----|--------------|-----|
| GOOD               | 27  | GOOD              | 15  | GOOD         | 11  |
| POOR               | 15  | POOR              | 27  | POOR         | 31  |







#### **Parameters Not Achieving Environmental Objectives in Groundwater Bodies**

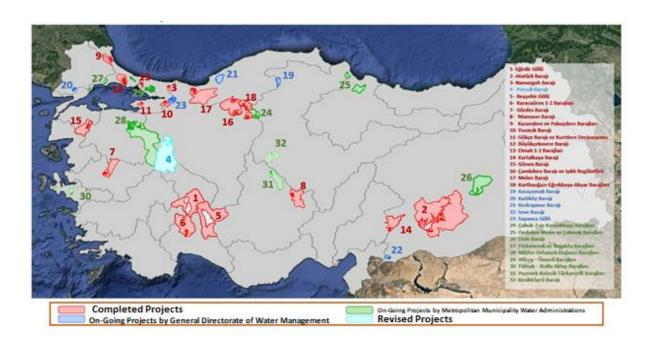
Electrical Conductivity, Chloride, Nitrite, Sulfate, Nitrate, Arsenic, Total Kjeldahl Nitrogen, Nickel, Total Nitrogen, Boron, Ammonium, Mercury, Antimony, Iron, Total Phosphorus, Aluminum, Manganese, Titanium

## DRINKING WATER PROTECTION PLANS

The purpose of drinking water protection plans is to determine basin-specific protection areas and principles based on scientific data to improve and sustainably manage the quality and quantity of drinking water sources.

According to the Regulation on the Protection of Drinking-Water Basins:

- Protection plans for surface water sources that provide drinking water to metropolitan municipalities are prepared by the general directorates of water and sewage administrations of metropolitan municipalities in coordination with Ministry;
- Protection plans for surface water sources that provide drinking water to settlements outside of metropolitan municipalities are prepared by Ministry.

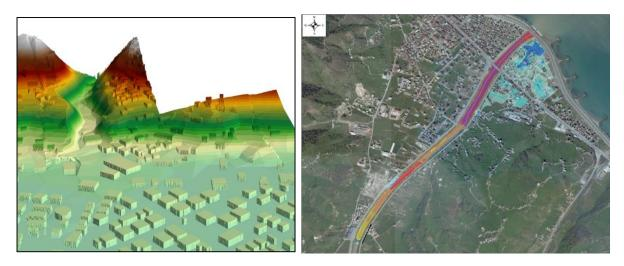


## FLOOD MANAGEMENT PLAN

Küçük Menderes River Basin Flood Management Plan (FMP) was completed in 2019.



Flood Hazard and Flood Risk maps are generated within the scope of Küçük Menderes River Basin Flood Management Plan. The necessary measures to be taken to prevent risks before, during, and after floods have been determined using these maps, as have the responsible institutions and the time of implementation of the measures.





To mitigate the effects of potential flood events in the Küçük Menderes River Basin, 248 measures have been identified under the following groups of mitigation measures within the scope of the Flood Management Plan.

- Improvement of bridges
- Cleaning of stream beds
- Improvement of culverts
- Upper basin measures
- Data-Information Collection/ Production
- Education/ Informing/ Raising Awareness
- Stream rehabilitation
- Flood forecasting and early warning system

Mitigation measures determined within the scope of the plan are still being tracked via the Flood and Drought Plans Tracking Web Application in 2019 and the National Water Information System (USBS) in 2020.

## DROUGHT MANAGEMENT PLAN

Drought Management Plans (DMPs) are being prepared at the basin level for all of the water user sectors, including agriculture, in order to minimize the negative effects of possible drought risks and be prepared for drought. The aim of DMPs is to mitigate and prevent the negative impacts of possible droughts by determining the measures to be taken during water scarcity and the measures to be taken before, during, and after the drought periods in order to solve the drought problem as quickly as possible. Drought analyses, climatic and hydrological studies, sectoral vulnerability analyses, and drought maps are used to plan and direct studies such as recovery and intervention.



Küçük Menderes Basin DMP was started at 2016 and completed at 2018. The follow-up of the implementation of the measures included in the completed Drought Management Plans is carried out in 6-month periods and 6 years after the completion of the project, the update project of the same basin is made. Because of this reason, Küçük Menderes Basin DMP will be revised at 2024.

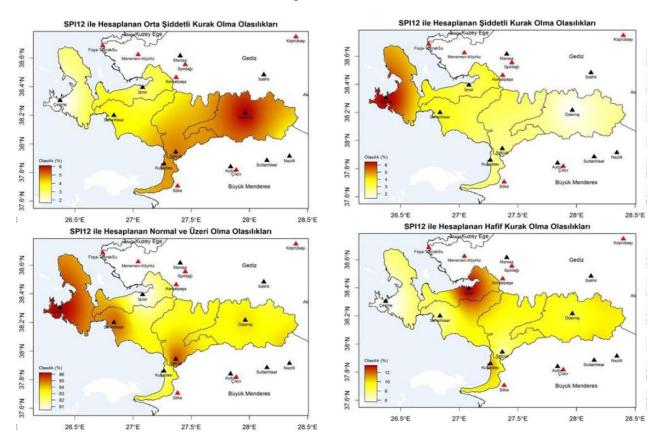
#### **Studies During the Preparation of Drought Management Plans:**



In order to prevent damage caused by possible droughts in the Küçük Menderes Basin, 27 measures have been determined under the measure groups of reducing water use/loss and Improving the Monitoring and Measurement Network within the scope of the Drought Management Plan.

Measures determined within the scope of the plan started to be followed via the Flood and Drought Plans Tracking Web Application as of 2019, and the National Water Information System (USBS) as of 2020.

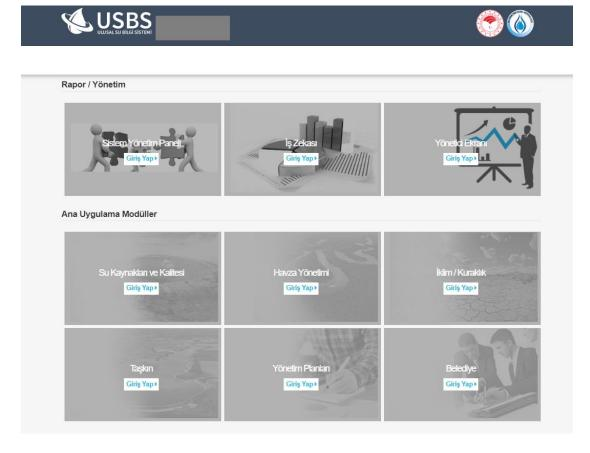
#### Possible Drought Risks in the Basin



# MONITORING, INVENTORY and WATER INFORMATION SYSTEM

Actions that are taken about water quality and quantity as follows:

- ❖ To acquire the data that has been produced for various purposes by different organizations,
- ❖ To enhance the quality of data,
- ❖ To prevent the production of data repeatedly,
- ❖ To enhance the accessibility of data,
- ❖ To determine and complete the missing/incomplete data,
- ❖ To set and apply a watershed-scale and sustainable monitoring system.



Graphical User Interface of National Water Information System (TRNWIS)

For the purpose of ecological-based assessment of water quality; biological, physicochemical, and hydromorphological monitoring studies were conducted in 25 basins across the country as part of the Project for the Establishment of a Reference Monitoring Network in Türkiye to identify natural and/or near-natural reference (unpolluted) sites that were not or minimally impacted by anthropogenic activities, and pristine water sources were identified.

Within the scope of the study, monitoring studies were carried out in a total of 37 locations in the Küçük Menderes River Basin, including 17 rivers, 6 lakes (3 natural, 3 heavily modified), 8 transitional waters, and 6 coastal waters, and 26 reference (unpolluted) water sources were identified. In addition, the ecological status of the monitored water bodies in the Küçük Menderes River Basin was determined as a result of the monitoring activities.

In the scope of monitoring activities, the smallest possible taxonomic level of all biological quality elements was identified and in this context 28 fish, 161 phytobenthos, 185 phytoplankton, 616 macroinvertebrate, 43 macroalgae/angiosperm and 31 macrophyte species were identified in the Küçük Menderes River Basin.

Additionally, for each biological quality element, the Reference Monitoring Network and Reference Monitoring Programs have been established, which include the monitoring stations determined in the reference sites, the parameters to be monitored at these stations, and the monitoring frequencies. In line with these monitoring programs, monitoring activities will be carried out regularly.



Ecological Status Assessment Results in the Küçük Menderes River Basin

## WATER REUSE



In the fight against possible water scarcity in our country in the future, it is necessary to develop practices related to the economical and planned use of existing water resources. One of these strategies, the option of reusing used water, is one of the most important methods of using water sparingly. With the recovery and use of used water, it is planned to reduce the need for existing water resources and to provide significant water savings. In the "Project for the Evaluation of Reuse Alternatives of Used Water", which was prepared specifically for 25 river basins in our country, both the reuse of wastewater treated in wastewater treatment plants and the water returned from agriculture were evaluated. With the evaluation, used water resources and reuse alternatives were determined. Used water resources was determined as waste water treated in wastewater treatment plants, drainage water returning from agriculture, cooling water and rain water. In the light of all this information, in the evaluation made specifically for the Küçük Menderes basin, the wastewater treated in the wastewater treatment plants and the water returned from the agriculture were determined as used water resources.

As a result of the calculations, the reuse potential, usage areas and gains of the used waters in the Küçük Menderes basin are given in the following figure.



11,6 million m<sup>3</sup> Water Storage



2,973 ha Agricultural Area Irrigation



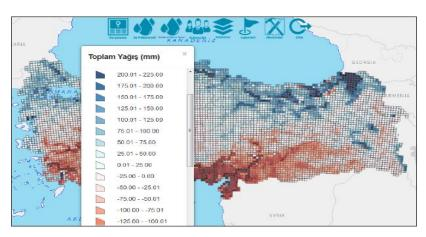
2,3 million m<sup>2</sup> Landscape Irrigation



29,5 million m3 Environmental Restoration

## IMPACTS OF CLIMATE CHANGE

The project on impacts of climate change on water resources was finalized in 2016.



According to the climate change projections made for 2015-2100 period:

it is expected that there will be a continuous increase in average temperatures. It is expected that the average temperature of the basin, which was 16,7°C according to 1971-2000 observations, will increase by at least 1,6°C, maximum 4,7°C in 2071-2100 period. It is expected that temperature increases for this period will predominate in the areas other than the coasts of Aegean.

According to the observations of 1971-2000, the average annual precipitation amount of the reference period of the basin was determined to be 695,6 mm. According to the 30-year projection results, there is no significant increase or decrease tendency for the total precipitation parameter and it is predicted that the basin will receive 20% less rainfall compared to the reference period in 2071-2100. It is expected that rainfall decreases for this period will predominate in the eastern parts of the basin.

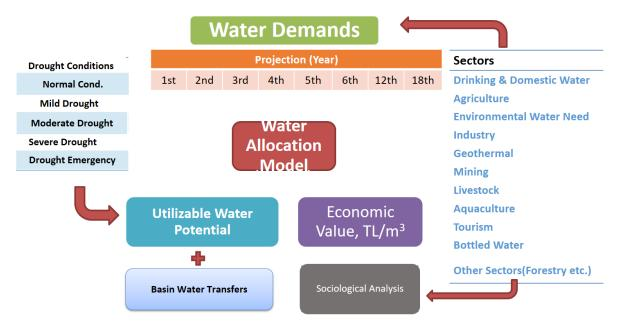
DSİ (Directorate General for State Hydraulic Works) data were used for hydrological model studies and the mean gross water potential of the basin for the reference period was determined to be 1.369 million 3/year. With the effect of climate change, it is predicted that in the period 2041-2100, the gross water potential of the basin could decrease up to 70%. However, in the same period, it is expected that the annual amount of water available will not meet the total water need, and the water deficit will be around 315 million m3/year.

As a result of the hydrogeological studies carried out, the hydrogeological reserve of groundwater of the basin was determined to be 56 km3. The technically and economically usable amount of this reserve, the possible reserve is calculated to be 32 km3. It is estimated that at the end of the century under the effects of the climate change, the hydrogeological reserve of the basin will decrease by 3% and possible reserve by 5%.

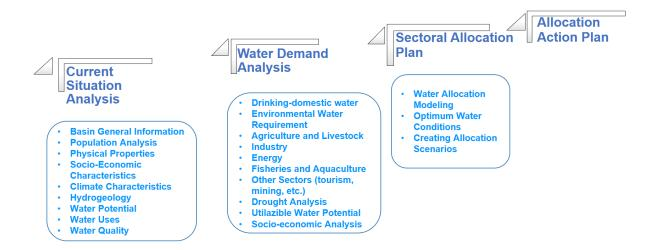
## SECTORAL WATER ALLOCATION PLAN

The increasing need and demand for water resources and the lack of availability of them in the desired quantity and quality, both spatially and temporally, require the most efficient use of existing resources for economic, environmental, and social benefits. Sectoral Water Allocation Plans are prepared to ensure the sharing of water resources at the basin and sub-basin scale, to plan for the future and to meet the water needs of each sector in an efficient and sustainable way by taking into account all drought conditions (normal, mild, moderate, severe and drought emergency).

Within the scope of the Sectoral Water Allocation Plans, the current status of the water resources potential at the basin/sub-basin scale is determined. Afterward, based on the results of the drought and climate change adaptation studies; the normal, mild drought, moderate drought, severe drought, and drought emergency conditions and the temporal (the first 6 years, 12th, and 18th years following the end of the project) and sub-basin-wide sectoral changes of water potential are identified in the basin.



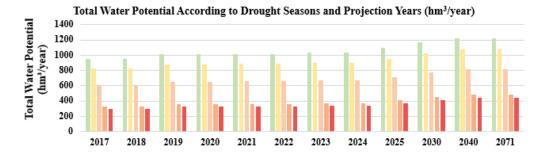
After calculating the water needs of each sector in all projection years; all physical, hydrological, socio-economic, and water quantity data obtained from the analysis studies are correlated with each other and sectoral water allocation plan scenarios are prepared through the model found appropriate. Moreover, in the water allocation model, sectoral prioritization is made by taking into account the socio-economic, hydrological structure, and water potential of the basin.



Sectoral Water Allocation Plan was prepared for the Kucuk Menderes Basin in 2019. In the basin water allocation plan, 40 water allocation scenarios were created in the projection years for the drinking-domestic, environment, agriculture, industry, and energy sectors in drought periods by using the water allocation model.

#### Normal Mild Drought Moderate Drought Severe Drought Drought

TOTAL WATER POTENTIAL ACCORDING TO PROJECTION YEARS



While prioritizing the sector in the water allocation model; criteria such as the hydrological structure of the basin, climatic conditions, drought situation, and socio-economic structure are taken into account. Therefore, sectoral prioritizations differ from basin to basin. However, the first priority is always given to drinking-domestic water and environmental water needs.

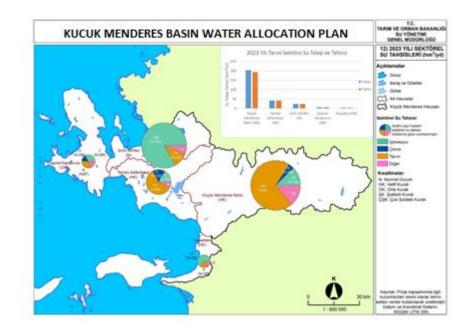
One of the most critical issues in Sectoral Water Allocation Plans is plant pattern optimization studies for different drought conditions in the agricultural sector, which uses a significant part of our country's water potential. By determining the water needs of the agricultural sector in advance and predicting possible droughts; optimum plant patterns are created that will enable the producers to continue production and increase their net income even they are faced with decreasing surface and groundwater resources.

#### **AGRICULTURE SECTOR**

#### **Plant Pattern Optimization**



In the plan, the economic added value of the currently allocated water in the sectors and the economic added values within the scope of the planned scenarios are calculated. By determining the optimization of the benefits of water allocation and taking into account all drought conditions, the allocation plan is created on a basin / sub-basin basis. By determining the potential of water resources, the changes, and sectoral developments; Optimum sectoral water usage conditions are decided by taking into account the social effects while maximizing the economic benefit.



Within the scope of Sectoral Water Allocation Plans, Action Plans are prepared in which all responsible/related institutions and organizations are determined for the measures and implementation of the measures. The measures determined in the Action Plan are followed up annually. Kucuk Menderes Basin Sectoral Water Allocation Plan and Action Plan entered into force with the Ministry Circular No. 2020/9.